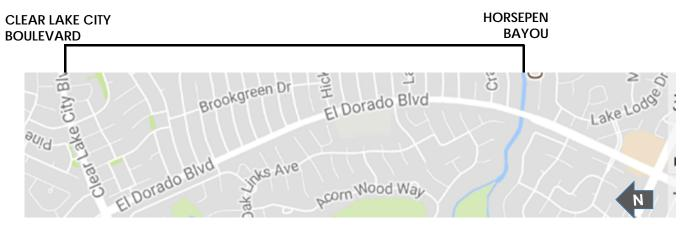


El Dorado Boulevard Reconstruction - Design Input

Thomas Artz | Acting Assistant Director | November 30, 2017

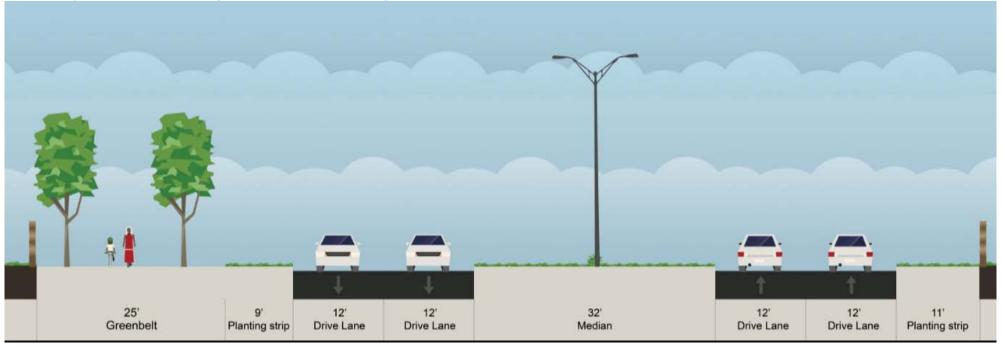
El Dorado Boulevard Reconstruction Project Overview

- CIP No. N-100035
- Project in partnership with Harris County Precinct 2
- Improvements will include:
 - Expansion of roadway to four lanes with center median and bridge over Horsepen Bayou
 - Concrete Pavement
 - Reconfiguring of necessary electrical poles to center of median



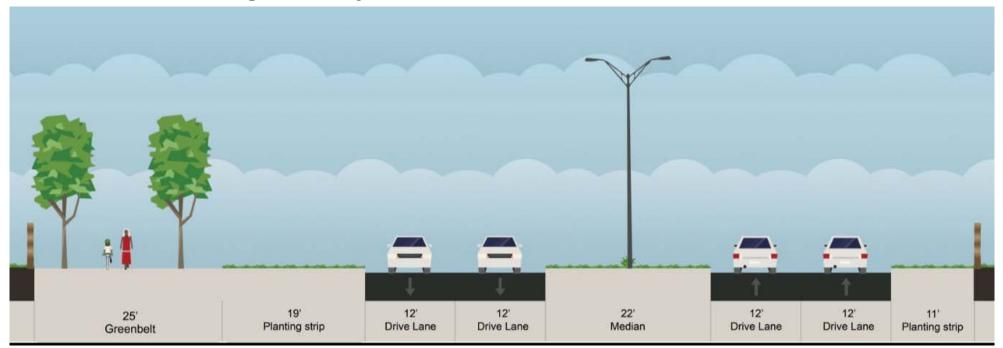
El Dorado Boulevard Reconstruction Option 1 (32-foot median)

- Cost of pole relocation minimized
- May result in mitigation of some greenbelt trees



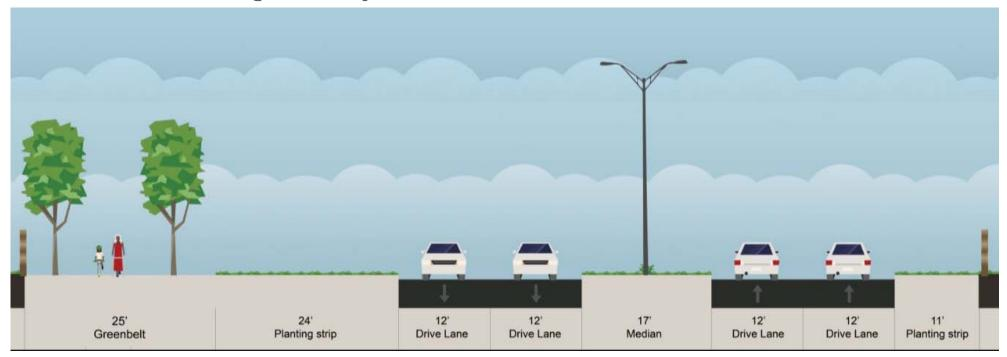
El Dorado Boulevard Reconstruction Option 2 (22-foot median) – Preferred Alternative

- Cost of pole relocation increases
- Greenbelt tree mitigation may occur to lesser extent



El Dorado Boulevard Reconstruction Option 3 (17-foot median)

- Cost of pole relocation greatly increases
- Greenbelt tree mitigation may occur to lesser extent



El Dorado Boulevard Reconstruction Next Steps



El Dorado Boulevard Reconstruction We Want Your Input

Fill out a comment card tonight

Or email us your comments at: rebuildhouston@houstontx.gov www.RebuildHouston.org

POUR INPUT BY December 15, 2017 WILL HELP US STAY ON SCHEDULE

