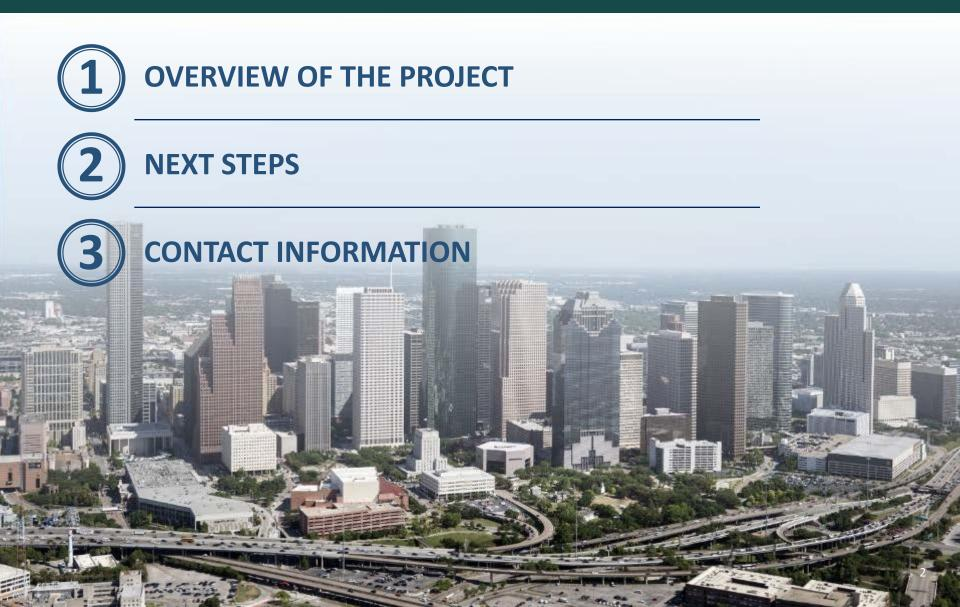


Mark Loethen, P.E., CFM, Deputy Director









Freeway Manor | Gulfway Terrace Area Reconstruction Project M-410008: Examples of Current Conditions

 \mathcal{O}

Drainage/Pavement/Bike Lane

Freeway Manor | Gulfway Terrace Area Reconstruction Project Identified Improvement Needs



Improve storm drainage



Improve water and wastewater as needed



Improve pavement conditions



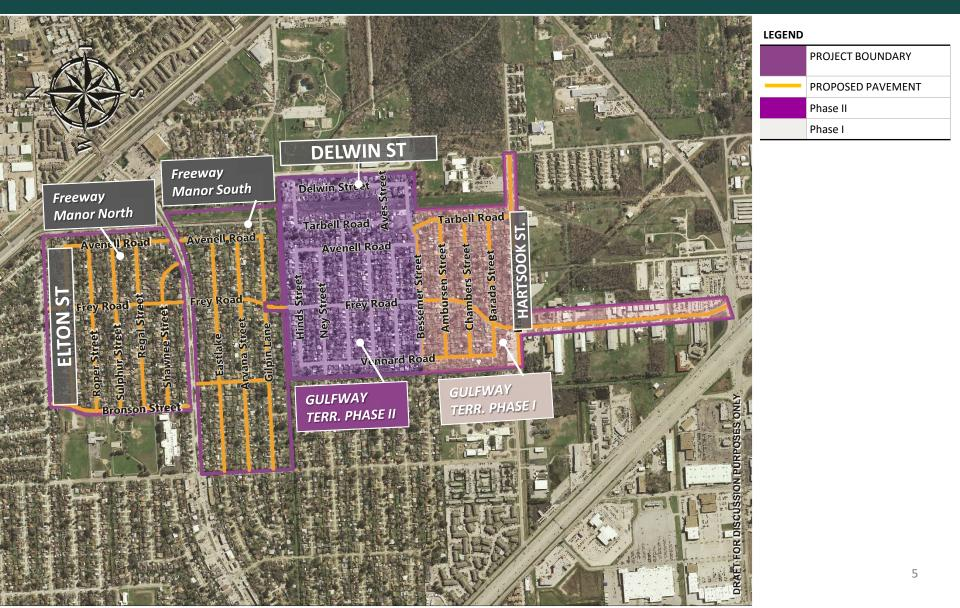
Pedestrian safety and accessibility

Improve existing bike lanes

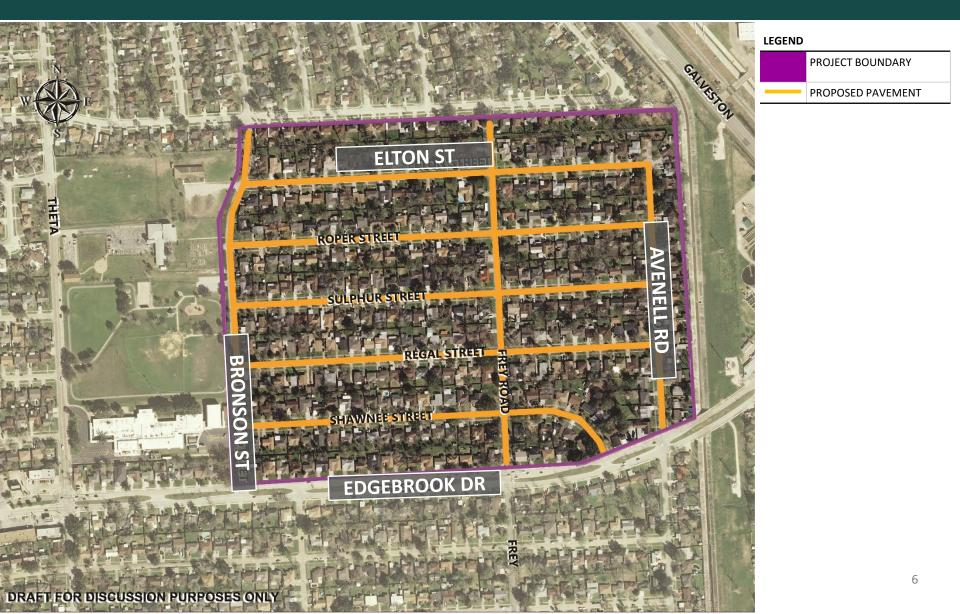




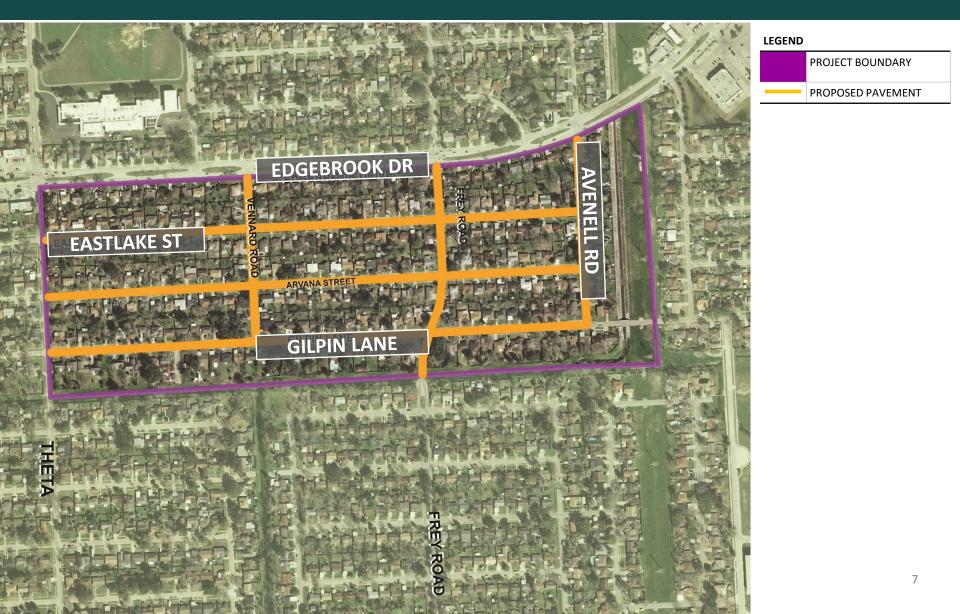
Frey Rd. and the intersecting streets between Elton Street to the north, Delwin Street to the East, and Hartsook Street at the south



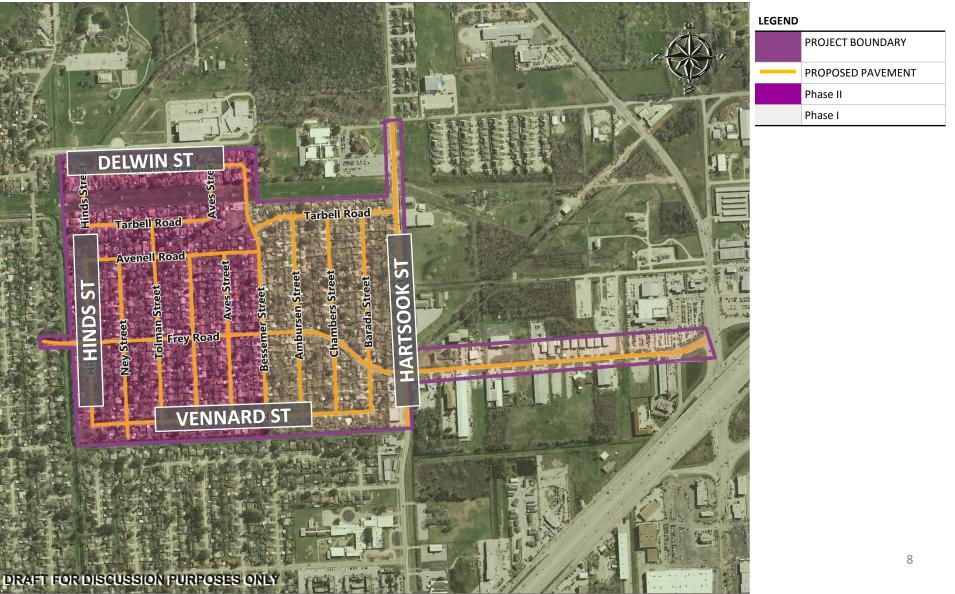
Freeway Manor North Map Detail: Frey Rd. and intersecting streets between Elton St. to the north, Avenell Rd. to the east, Edgebrook Dr. to the south and Bronson St. to the west



Freeway Manor South Map Detail: Frey Rd. and intersecting streets between Edgebrook to the north, Avenell to the east, Gilpin Ln. to the south, with the boundary ending just east of Theta



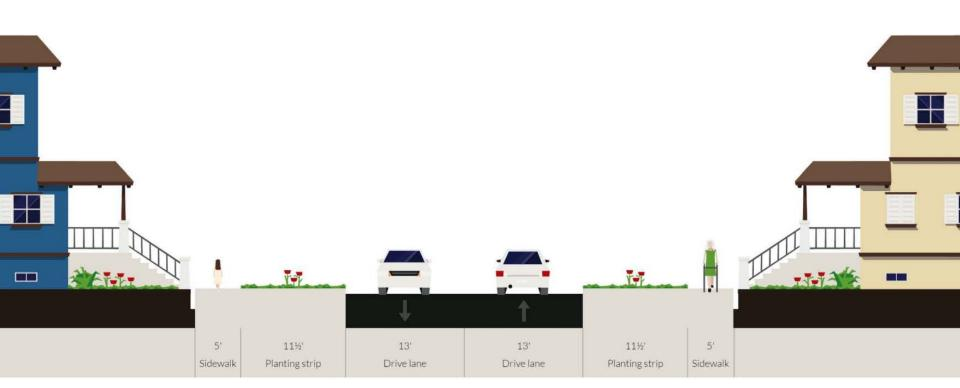
Gulfway Terrace Map Detail: Gulfway Terrace will be constructed in two phases. Phase I ends at begins at Hinds St. to the north and ends at Bessemer St. Phase II begins at Bessemer St. and extends just beyond Hartsook St.



What are we doing to improve your drainage?



Freeway Manor | Gulfway Terrace Area Reconstruction Project Proposed Cross Section - Typical Neighborhood Street, 60-ft right-of-way

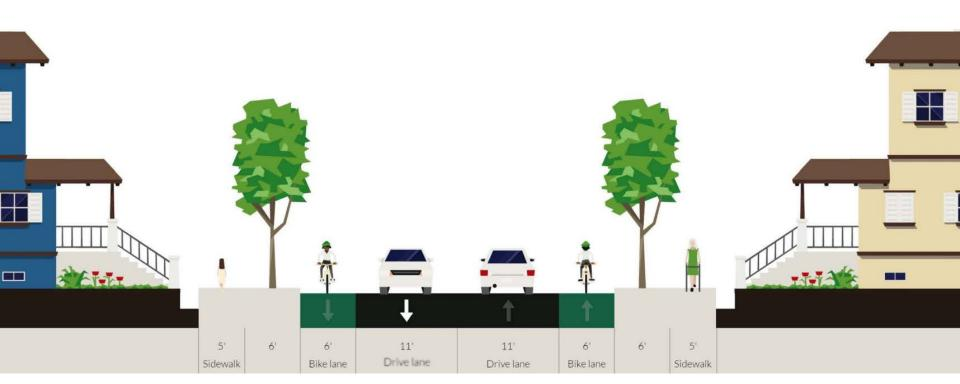


TEMPORARY VISUAL FOR DISCUSSION PURPOSES ONLY

Freeway Manor | Gulfway Terrace Area Reconstruction Project Existing Cross Section - Frey Road from the Bridge to Hartsook



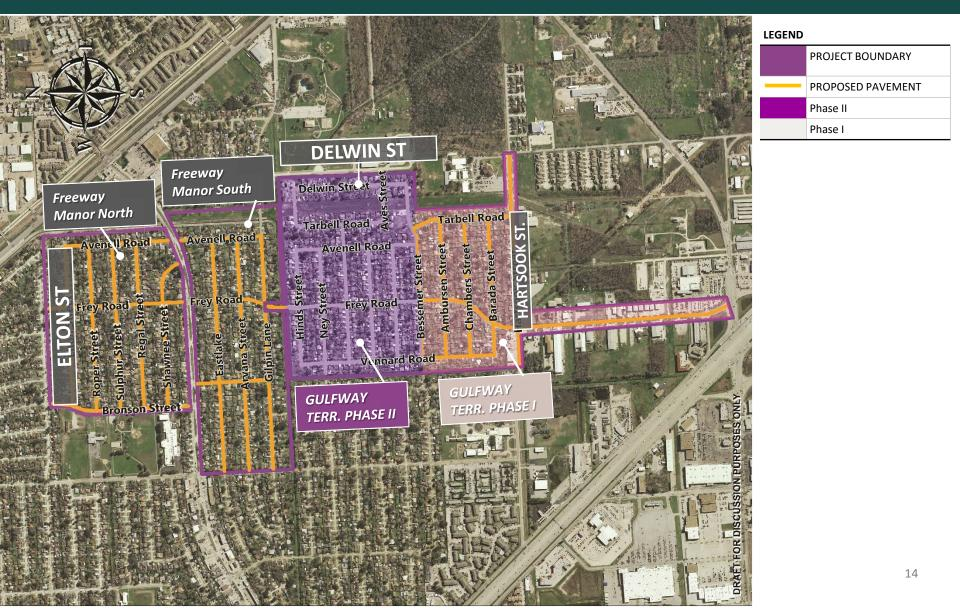
Freeway Manor | Gulfway Terrace Area Reconstruction Project Proposed Cross Section - Frey Road from Edgebrook Drive to Shaver Road



TEMPORARY VISUAL FOR DISCUSSION PURPOSES ONLY



Frey Rd. and the intersecting streets between Elton Street to the north, Delwin Street to the East, and Hartsook Street at the south



Floodway and Floodplain Map



We Want Your Input

Fill out a comment card tonight

Or email us your comments at: pweplanning@houstontx.gov www.RebuildHouston.org

YOUR INPUT BY August 29, 2016 WILL HELP US STAY ON SCHEDULE







THANK YOU

Please leave your comment cards at the sign-in table.



