
Gray & Taft AREA RECONSTRUCTION







April 6, 2016



Presentation Roadmap

- 1. What is ReBuild Houston?
- 2. Overview of the Project
- 3. Next Steps
- 4. Contact information

What is ReBuild Houston?

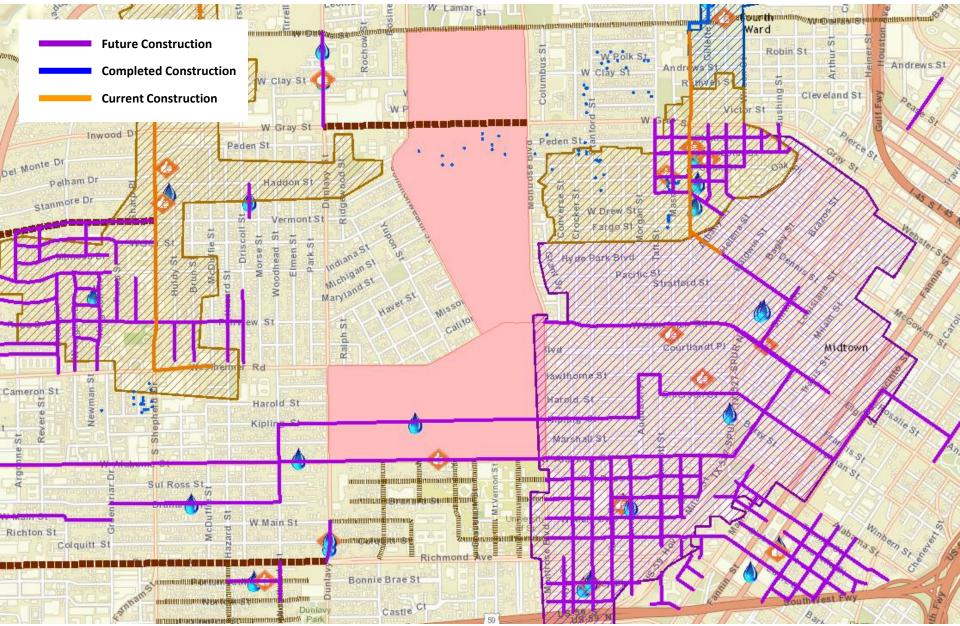
Approved by voters in 2010 Pay-as-you-go approach = No new debt! Greatest need areas first



ReBuild Houston Goals

Reduce impact of flooding Improve mobility Quality of life

www.RebuildHouston.org



Gray & Taft Area – Current Conditions







Missing/Incomplete/Narrow Sidewalks



Poor Pavement Condition

Gray & Taft Area – Priorities



Improve pavement condition



Improve traffic mobility and on-street parking



Improve pedestrian safety and accessibility



Improve storm, water and sewer systems



Gray & Taft Area Reconstruction

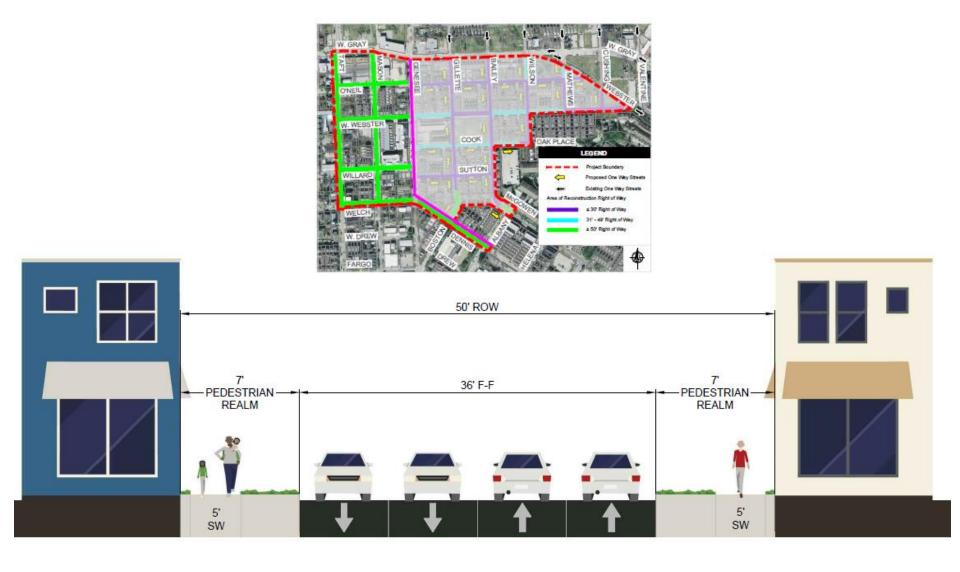
CIP Project Number N-210008 Design: 2016 Construction: 2020

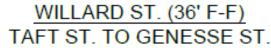


50-60 foot Right of Way - Proposed



50 foot Right of Way - Proposed





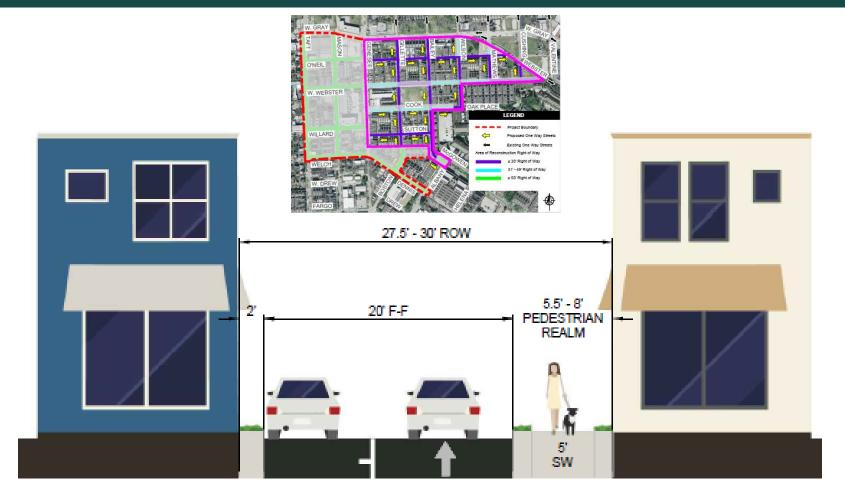
30-35 foot Right of Way – Proposed



W. WEBSTER ST. (26' F-F) GENESEE ST. TO MATHEWS ST.

W. WEBSTER ST. (22' F-F) MATHEWS ST. TO WEBSTER AVE.

27-30 foot Right of Way – Proposed



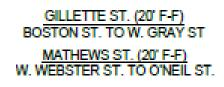
SUTTON ST. (20' F-F) GENESEE ST. TO BAILEY ST. BAILEY ST. (20' F-F)

McGOWEN ST. TO W. GRAY ST.

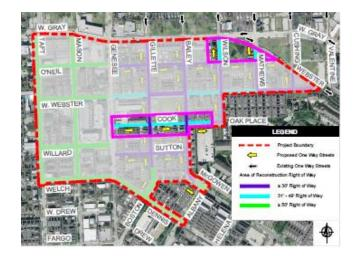
O'NEIL ST. (20' F-F) 12 GENESEE ST. TO WEBSTER AVE. WILSON ST. (20' F-F) COOK ST. TO O'NEIL ST.

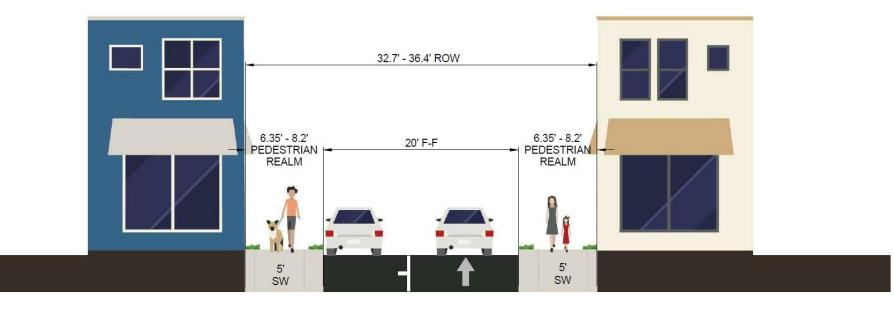
CUSHING ST. (20' F-F) W. WEBSTER ST. TO WEBSTER ST.

COOK ST. (20' F-F) ≈70' WEST OF WILSON ST. TO WILSON ST.



33-36 foot Right of Way – Proposed





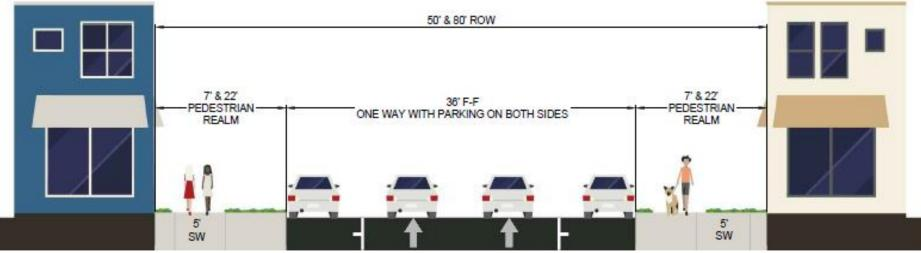
13 O'NEIL ST. TO W. GRAY ST.

COOK ST. (20' F-F) GENESSE ST. TO ≈70' WEST OF WILSON ST.



50 - 80 foot Right of Way - Proposed





McGOWEN (38' F-F) SOUTH OF BAILEY ST. TO ALBANY ST.

BOSTON/GILLETTE ST. (36' F-F) NORTH OF DENNIS TO SOUTH OF GILLETTE

Gray & Taft Area – Proposed Improvements



Reconstruct streets with asphalt Convert narrow two-way streets to one-way streets with street-side parking

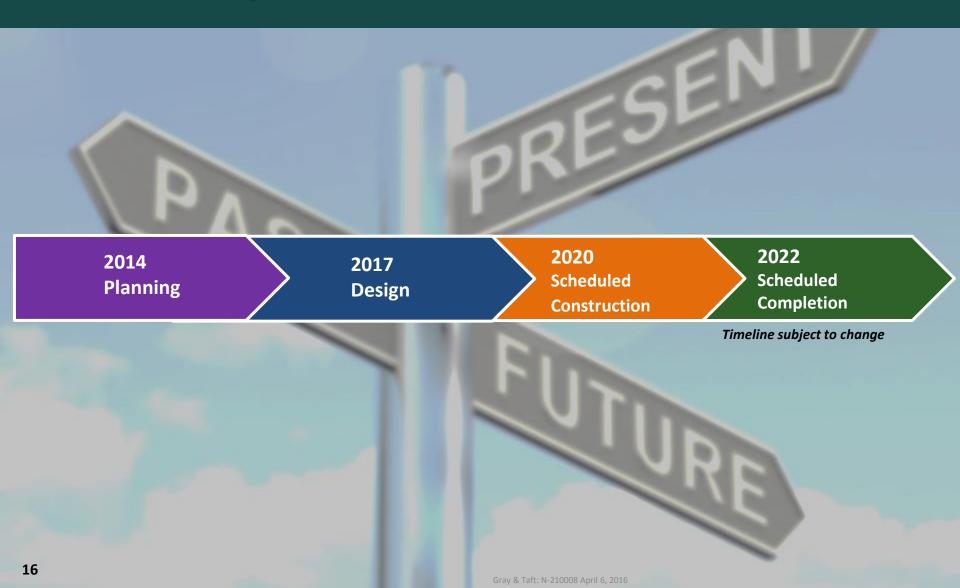


Reconstruct sidewalks and ramps to meet ADA requirements



Replace storm, water and sewer systems as necessary

Next Steps Gray & Taft Area Reconstruction



We Welcome Your Input

COMMENT CARD	With Bar
Date fill in all into	
Name Address	oncern? Let mission
Name Address Email Do you have a question or d	and a
	Dest way to contact you. Lived to the
the	Dest Wal
What is .	

WAYS YOU CAN COMMENT:

- Fill out a comment card tonight!
- Email us your comments at: pweplanning@houstontx.gov
- Visit: <u>www.RebuildHouston.org</u>

Submitting your input on or before MAY 6th 2016 will help us stay on schedule

