

Kirkwood Corridor Reconstruction Meeting

CIP No. N-100029

Mark L. Loethen, P.E., *Deputy Director*

Planning & Development Services Division

September 29th, 2016





AGENDA

- 1 OVERVIEW OF THE PROJECT
- 2 NEXT STEPS



What is a Right-of-Way (ROW)?

A **right-of-way** is the portion of land granted or reserved for public infrastructure use.









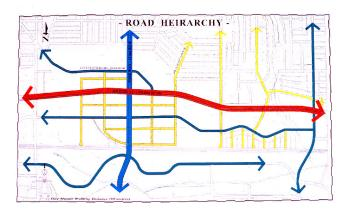


What is a "Major Thoroughfare"?

Major Thoroughfare & Freeway Plan - http://www.houstontx.gov/planning/mobility/MTFP.html

Major Thoroughfares are those streets designed for fast, heavy traffic, and are intended to serve as traffic arteries of considerable length and continuity throughout the community. The location of these streets is based on a grid system covering the area within the City's jurisdiction, which provides a theoretical spacing of Major Thoroughfares at one mile intervals.

Kirkwood has been a designated Major Thoroughfare since 1957.









Nottingham (North Kirkwood) M-000247 update

- Nearly 700 comments received regarding median widths and the preservation of trees
- Comment period closed August 12th
- Currently in analysis and integrating comments into design as appropriate and feasible







Kirkwood Reconstruction: Westheimer to Buffalo Bayou Examples of Current Conditions

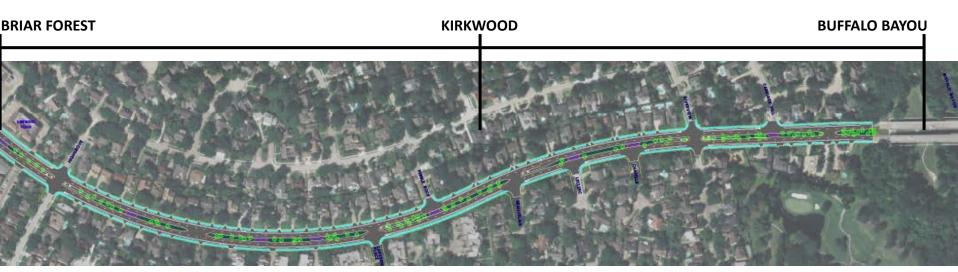


Kirkwood Reconstruction: Westheimer to Buffalo Bayou Examples of Current Conditions



Kirkwood Reconstruction: Briar Forest to Buffalo Bayou Project Area Overview – Subproject I

LEGEND							
	TREE TO REMAIN		EXISTING RIGHT-OF-WAY (ROW)		6' SIDEWALK		
	EXISTING MEDIAN		NEW MEDIAN	#	REPLACED SIGNALS		
	PROPOSED MEDIAN		NEW PAVEMENT	XX	ACCESS MANAGEMENT		
				CA X			

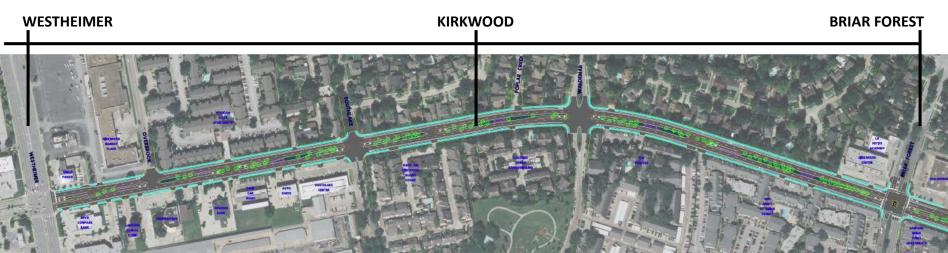


^{*} MEDIAN TREES ARE TO BE PROTECTED OR RELOCATED.

DRAFT FOR EXHIBIT ONLY

Kirkwood Reconstruction: Westheimer to Briar Forest Project Area Overview – Subproject II

LE	EGEND				
\odot	TREE TO REMAIN		EXISTING RIGHT-OF-WAY (ROW)		6' SIDEWALK
	EXISTING MEDIAN		NEW MEDIAN	₹	REPLACED SIGNALS
	PROPOSED MEDIAN		NEW PAVEMENT	$ \times \times $	ACCESS MANAGEMENT
WESTHEIMER			KIRKWOOD		BRIAR FOREST



^{*} MEDIAN TREES ARE TO BE PROTECTED OR RELOCATED.

DRAFT FOR EXHIBIT ONLY

Kirkwood Reconstruction: Westheimer to Buffalo Bayou Identified Improvement Needs



Improve storm drainage



Improve pavement conditions and mobility



Improve water and wastewater as needed



Pedestrian safety and accessibility



Improve existing bike lanes

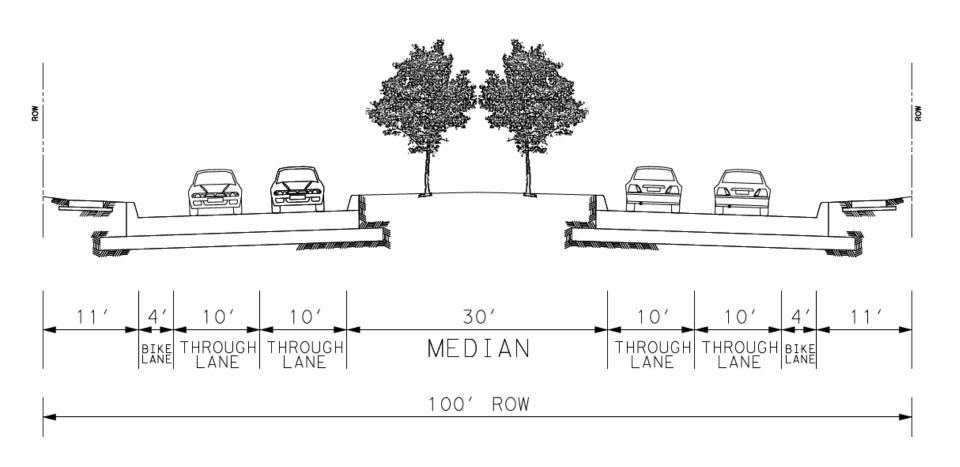




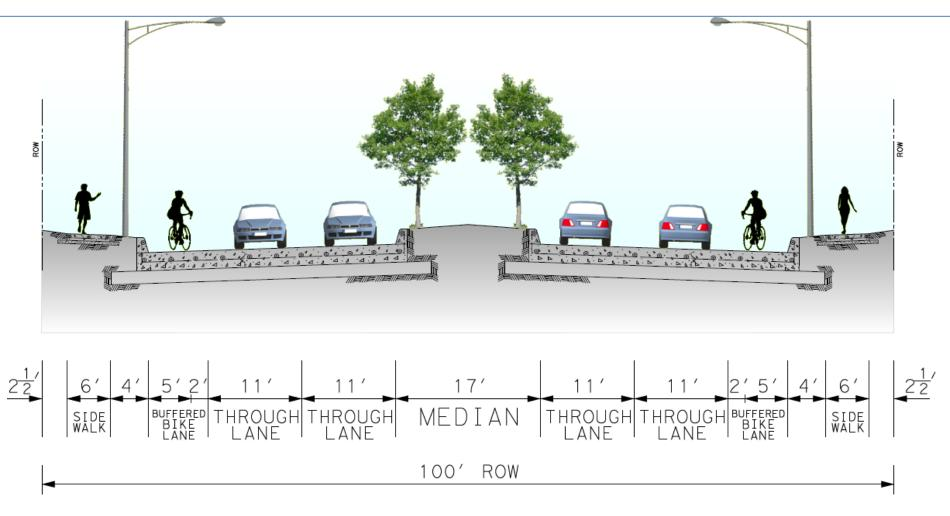




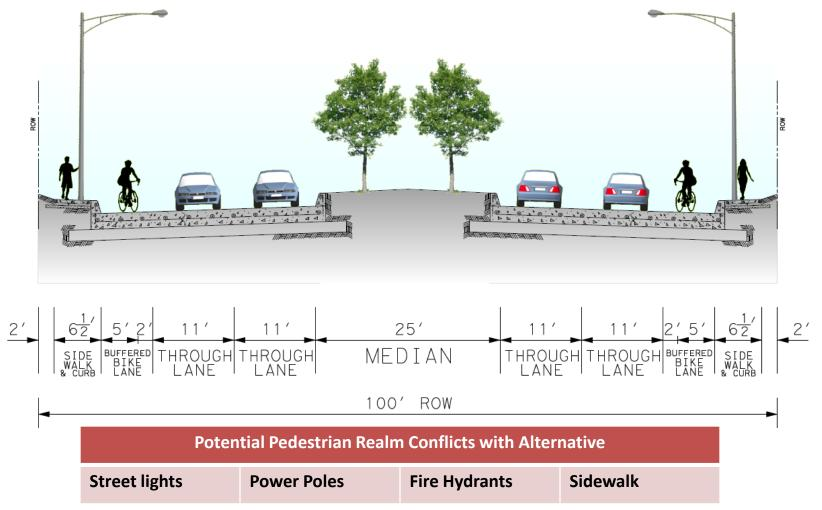
Kirkwood Reconstruction: Westheimer to Buffalo Bayou Existing Cross Section



Kirkwood Reconstruction: Westheimer to Buffalo Bayou Proposed Typical Cross Section



Kirkwood Reconstruction: Westheimer to Buffalo Bayou Alternate Proposed Typical Cross Section



September 8, 2016 Stakeholder Meeting

Feedback Review

We appreciate the input received during the stakeholder meeting. Here is one example of what we heard:

CHALLENGE

PWE will work with the HCFCD and Harris County to provide access to Terry Hershey Park from Kirkwood bike lanes and sidewalks

RECOMMENDATIONS/SOLUTIONS

Submit recommendations for a connection between Kirkwood and Terry Hershey Park

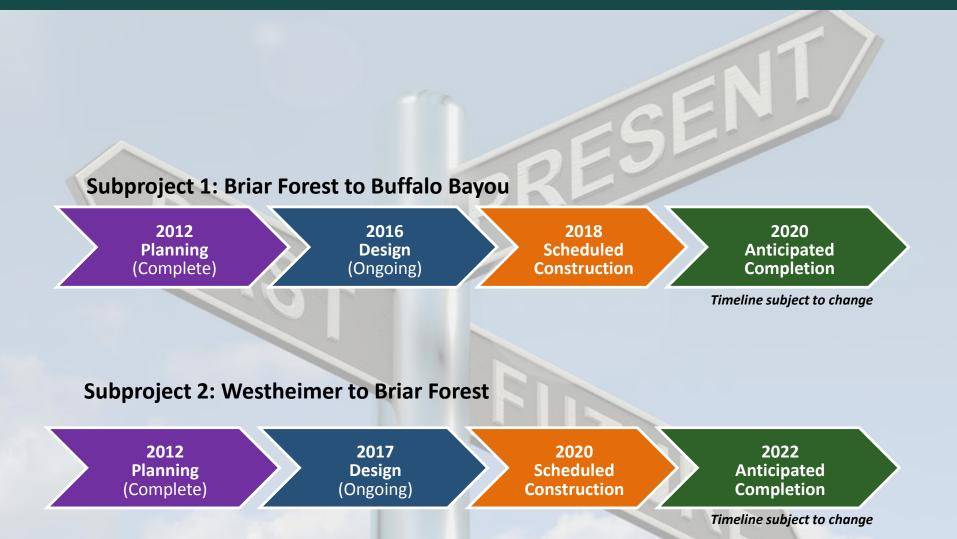
There is an option to also recommend wayfinding signs as a 'detour' through neighborhood







Kirkwood Reconstruction: Westheimer to Buffalo Bayou Next Steps



Kirkwood Reconstruction: Westheimer to Buffalo Bayou Improvements to Existing Bike Lanes



KIRKWOOD ROAD

- Existing bike lane is 4' in width and considered substandard
- Increase comfort level by introducing a 5' bike lane and a 3' buffer on street bike lane or a 6' exclusive side path for bikes
- Striped/painted bike lane and buffer allows for street sweeping and maintenance
- Substandard facilities are not considered safe, and will not be restriped along portions of the corridor not painted buffer programmed with the CIP project we are discussing today. To learn more, please visit the Houston Bike Plan.
- When funding is received, PWE will need to move the curb in this area to update the bike facility
- 6' bike lane or 5' bike lane with a 2'
 - 6' bike lane or 5' bike lane with a 2' painted buffer







Houston Bikeways Program

MATTHEW SEUBERT & ANITA HOLLMANN





WOMEN & BIKING FOCUS GROUP







■ @HOUSTONBIKEPLAN











Council Member David Robinson









Vision & Goals

By 2026, the City of Houston will be a Safer, More Accessible, Gold Level Bike-Friendly City

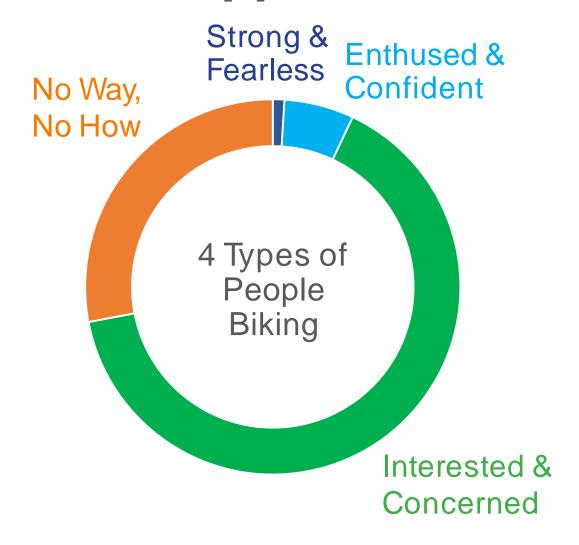








An inclusive approach





Integration of Bikes and Transit

Focus on High Comfort Facilities



Outreach

45 community meetings
60+ events
30 locations (transit centers, universities, etc.)

4,000+
online survey
responses

97% supportive feedback

600+ ideas & comments on interactive map

12 CIP meeting presentations (2016)



Partnership with BikeHouston and ambassadors allowed team to reach many more people and neighborhoods.

ROB LAZARO

REBUILD HOUSTON EXECUTIVE

We Want Your Input

Fill out a comment card tonight

Or email us your comments at: pweplanning@houstontx.gov www.RebuildHouston.org

October 31, 2016
WILL HELP US STAY ON SCHEDULE











THANK YOU

Please remember to leave your comment cards at the sign-in table



