

Presentation Roadmap

- 1. What is ReBuild Houston?
- 2. Overview of the Project
- 3. Next Steps
- 4. Contact information



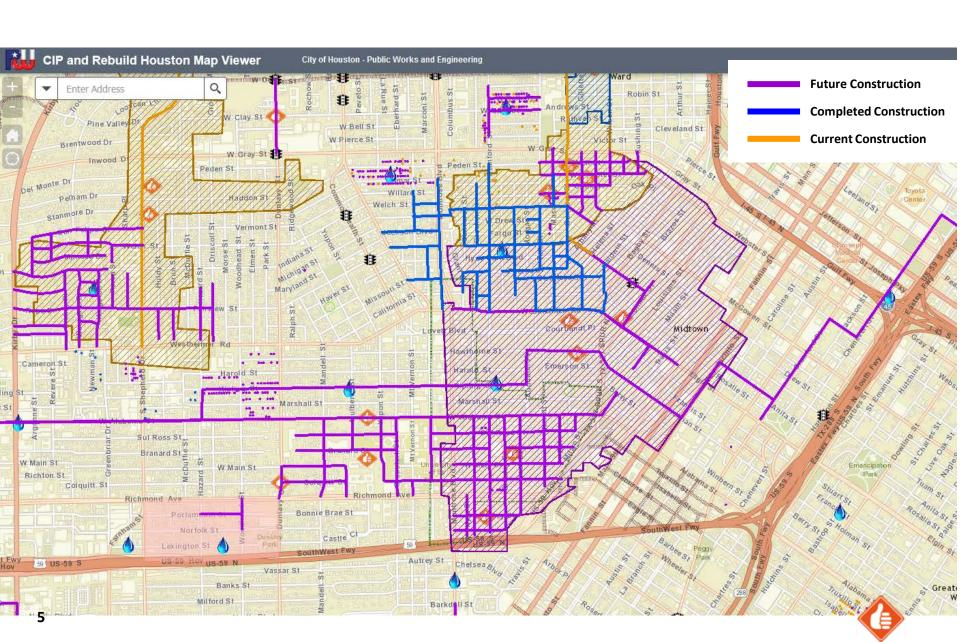
What is ReBuild Houston?

Approved by voters in 2010
Pay-as-you-go approach = No new debt!
Greatest need areas first





www.RebuildHouston.org





ROSELAND AREA RECONSTRUCTION









Roseland Area – Current Conditions



Roseland Area – Priorities



Improve pavement condition



Improve storm, water and sewer systems



Pedestrian safety and accessibility



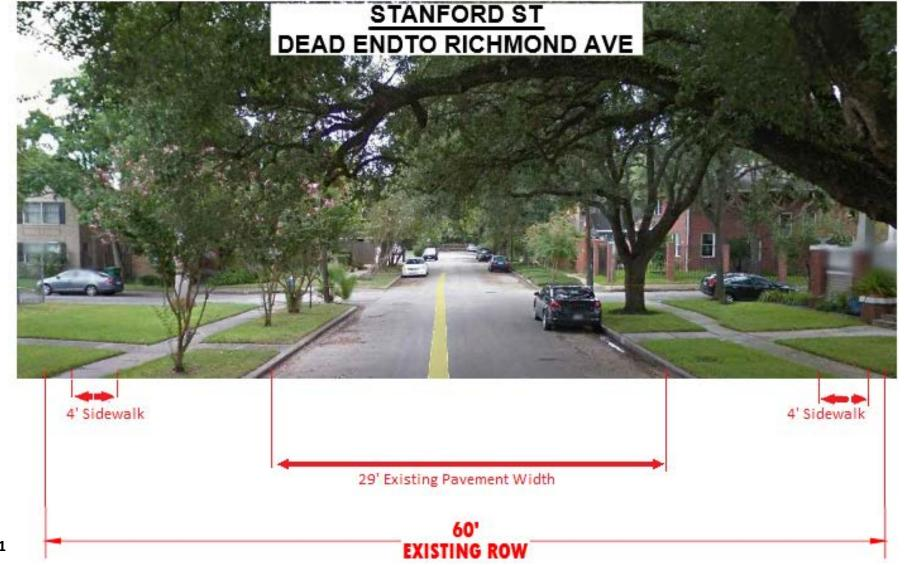
Roseland Area Reconstruction

CIP Project Number N-210005 Design: 2016

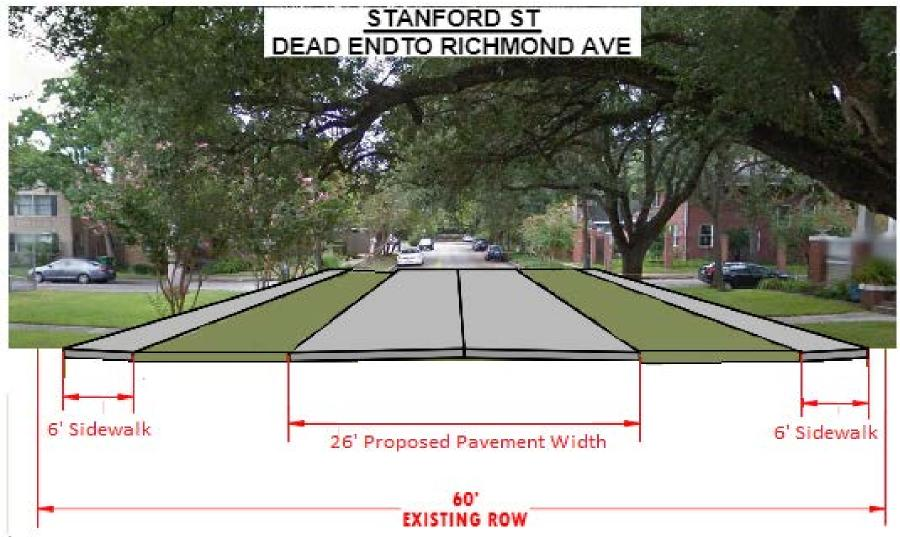
Construction: 2020



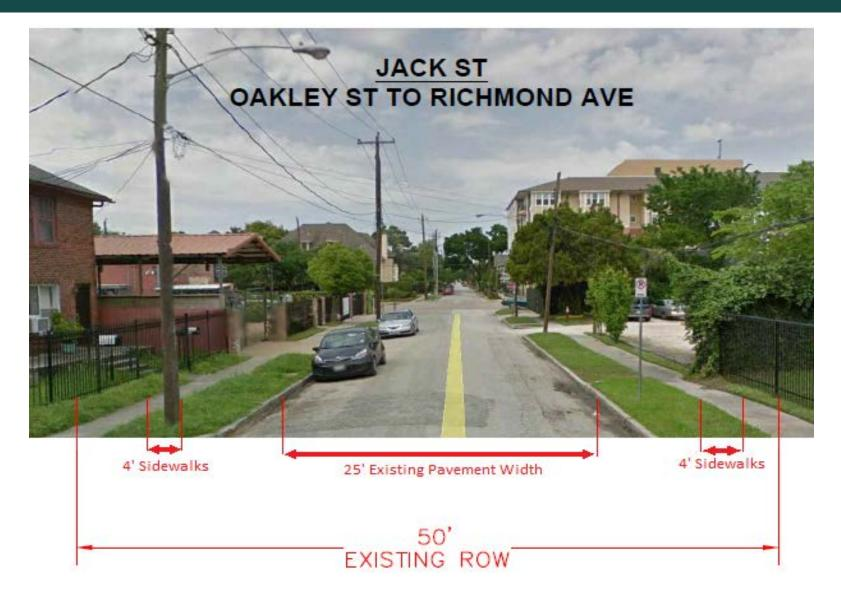
Roseland Area 60-foot Right of Way - Existing



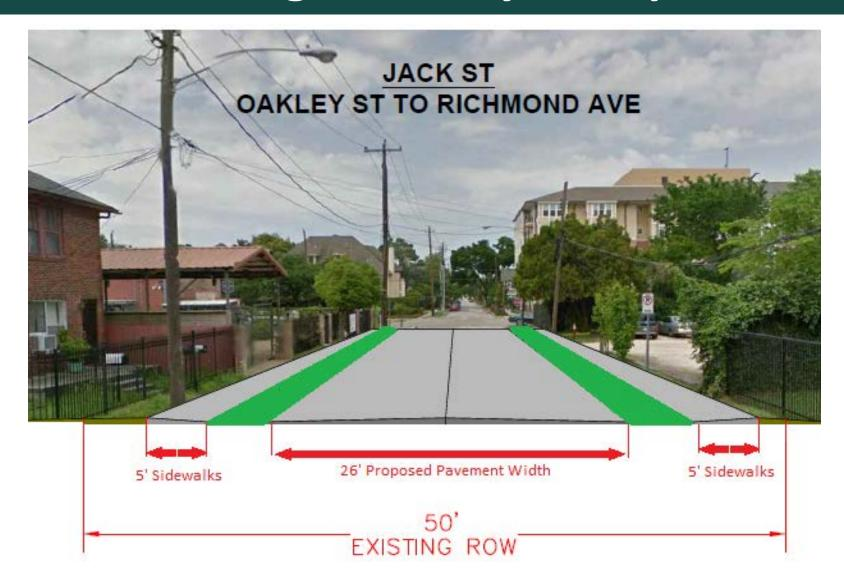
Roseland Area 60-foot Right of Way - Proposed




Roseland Area 50-foot Right of Way – Existing



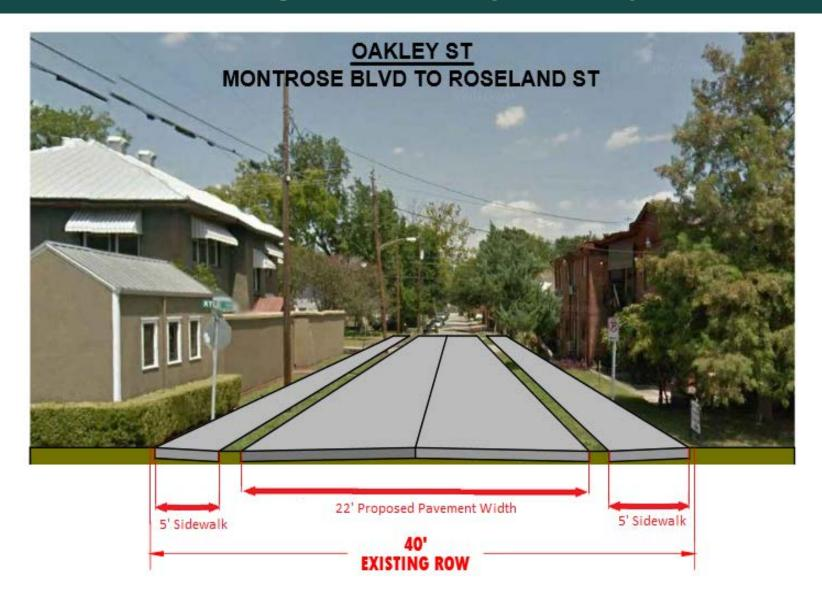
Roseland Area 50-foot Right of Way – Proposed



Roseland Area 40-foot Right of Way – Existing



Roseland Area 40-foot Right of Way - Proposed



Roseland Area - Proposed



Reconstruct streets



Replace storm, water and sewer systems as necessary




Reconstruct sidewalks to meet transit corridor standards
Ramps to meet ADA requirements



Next Steps Roseland Are Reconstruction



Please fill out a comment card!



Or email us your comments at: pweplanning@houstontx.gov
www.RebuildHouston.org

Provide your input **BEFORE JANUARY 7**th

