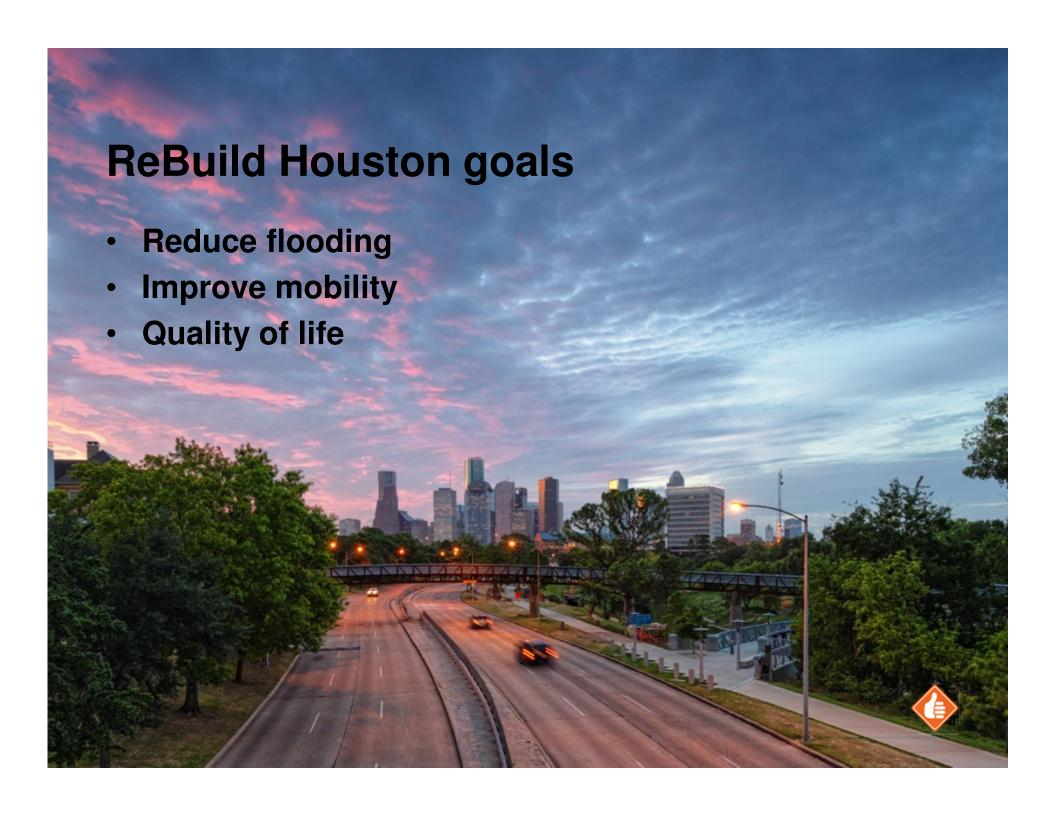


#### What is ReBuild Houston?

- Approved by voters in 2010
- Pay-as-you-go approach (no new debt)
- Greatest need areas first (with greatest benefit to communities)









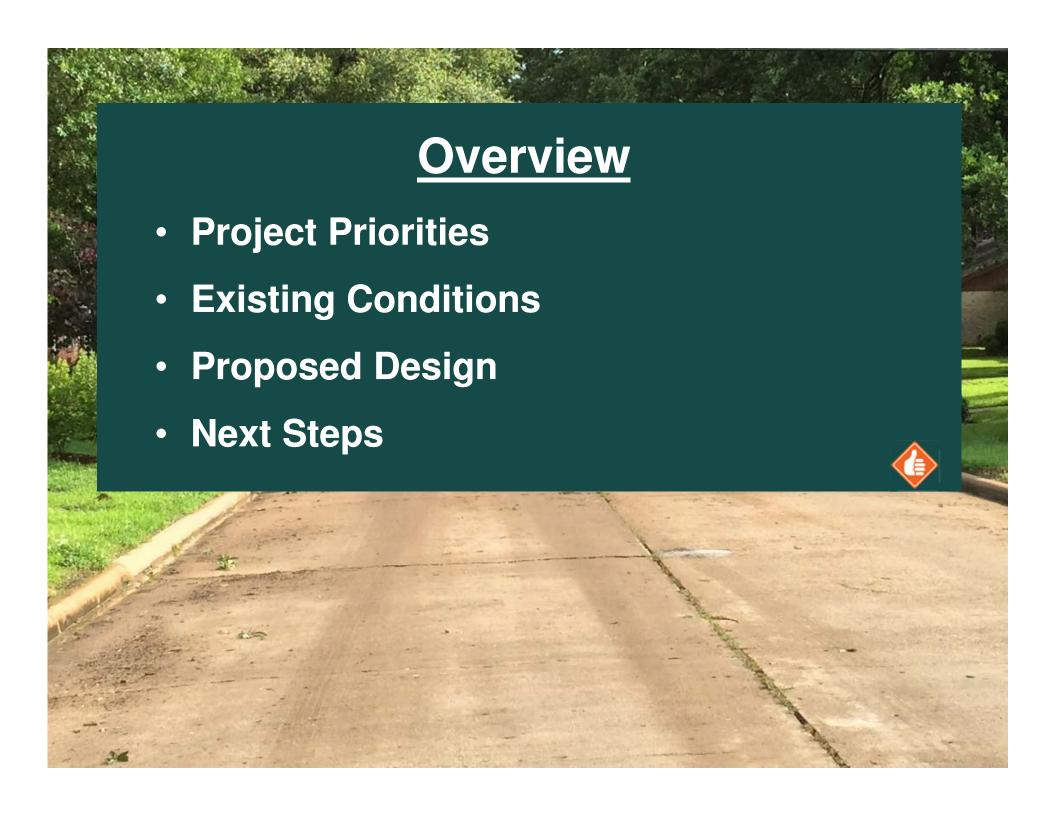




#### **Spring Shadows (North) Drainage**

(Between Kempwood Drive to the north and Buttermilk Creek on the south; and between Palo Pinto Drive on the east and Gessner Road to the west)





#### **Project priorities**



Improving storm drainage system



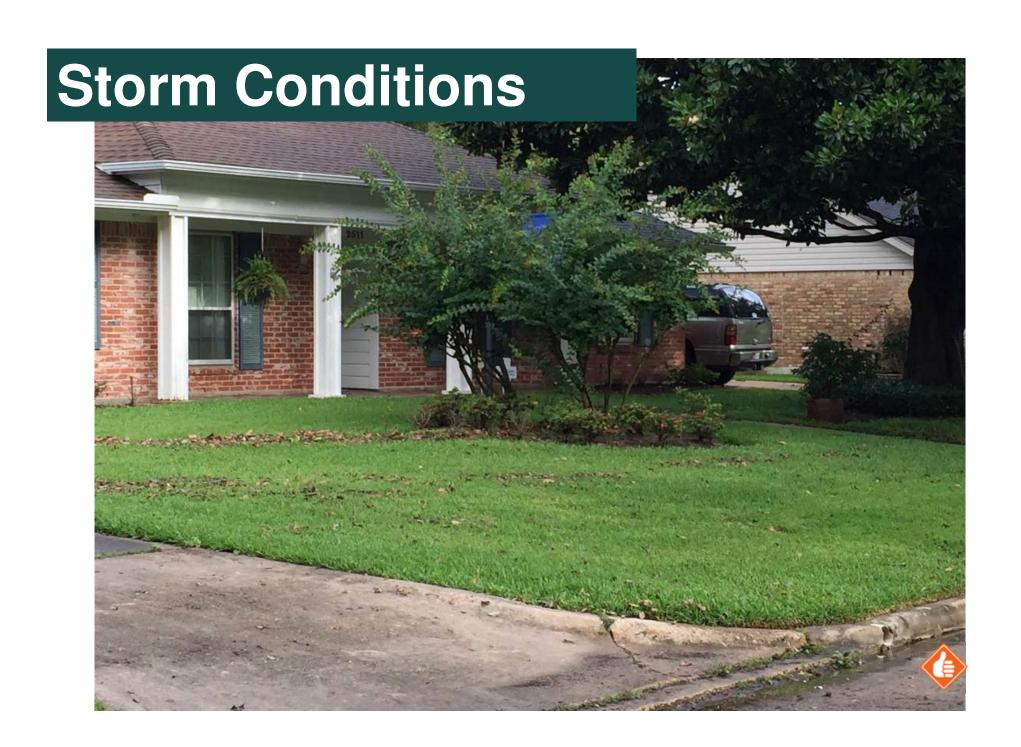
Improving pedestrian safety

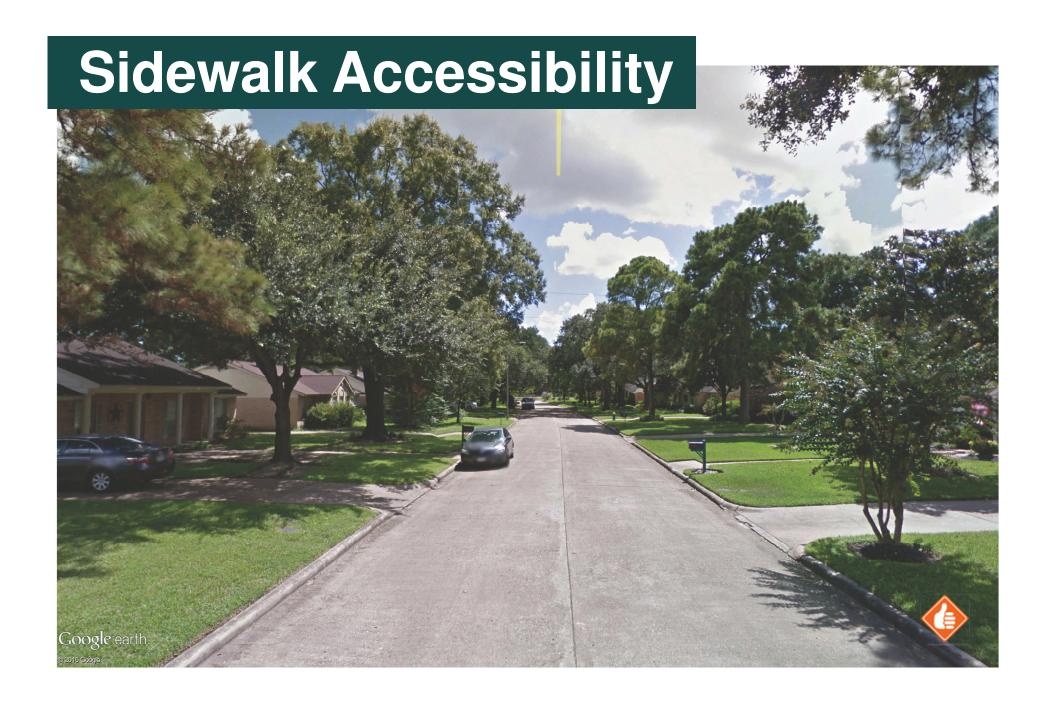


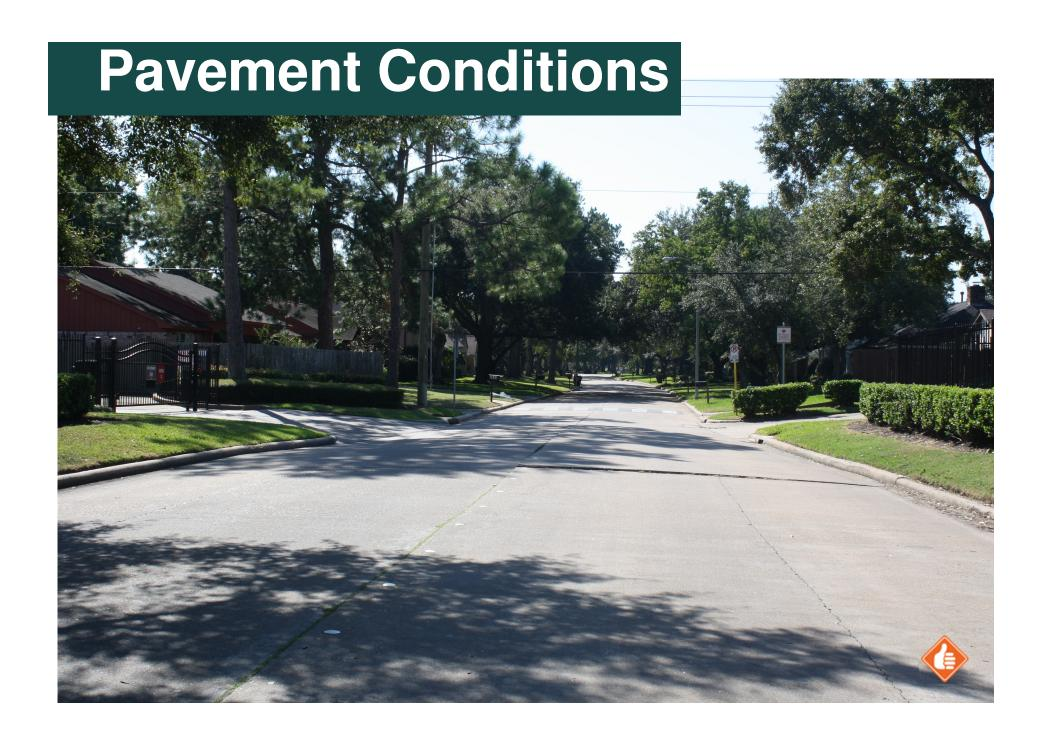
Improving pavement conditions












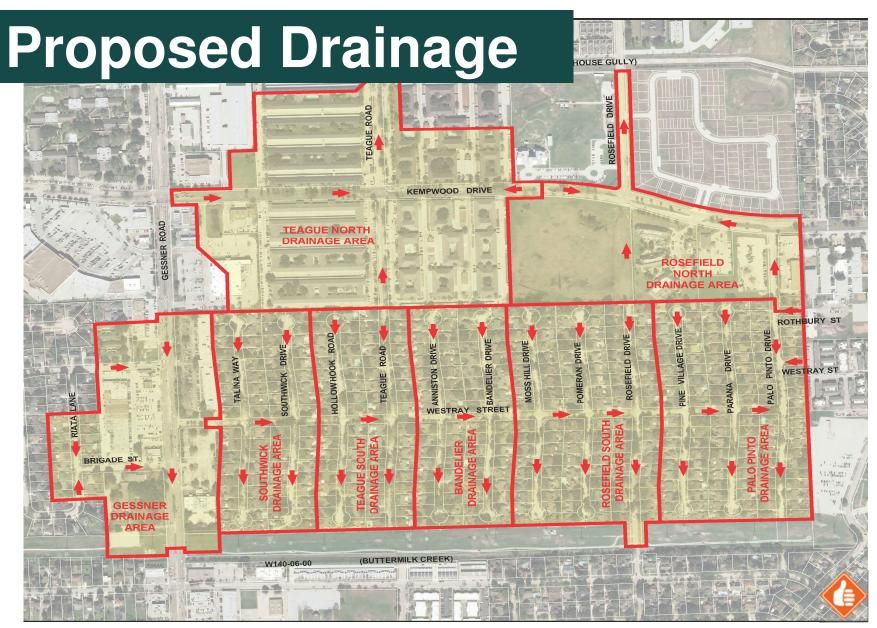
# **Existing Overland Flow**



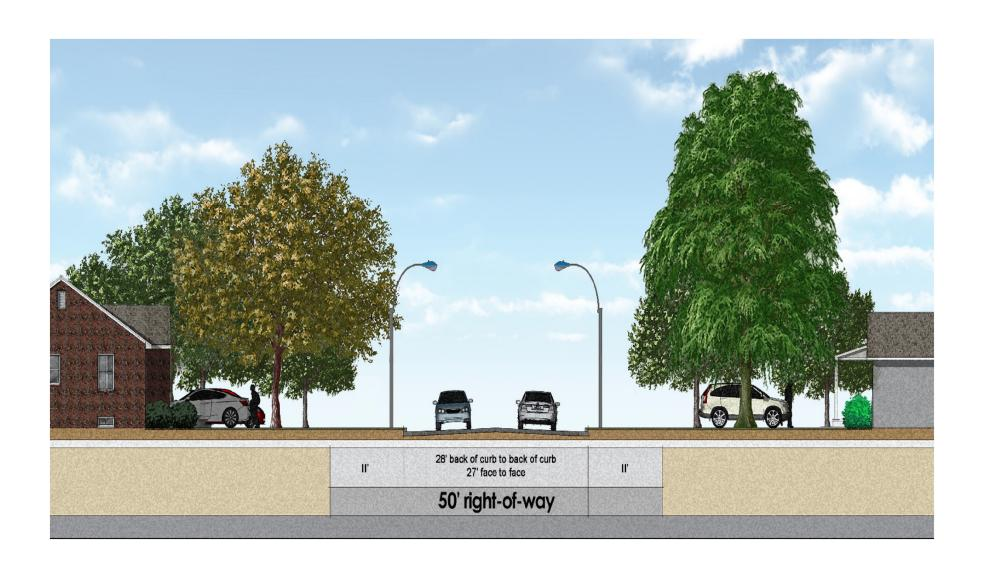
# **Existing Drainage**



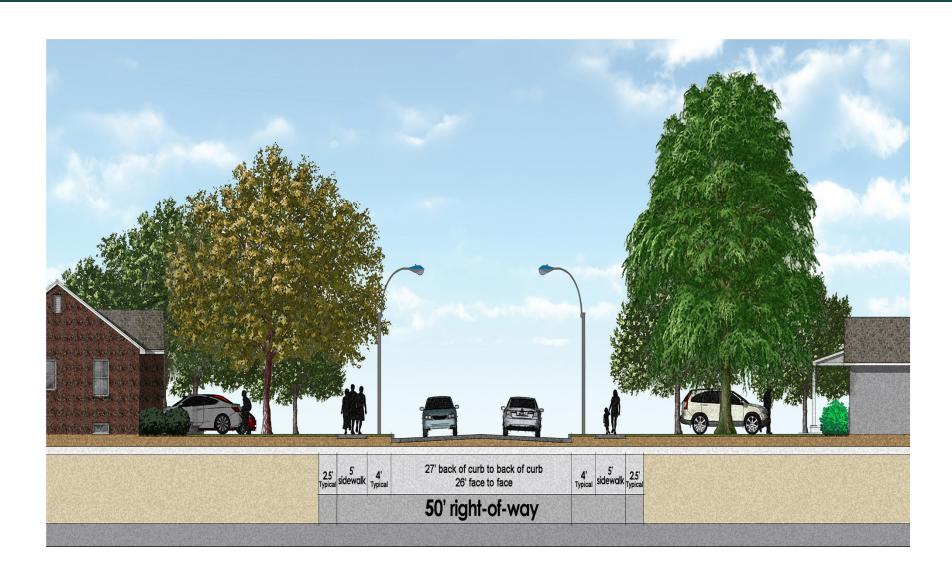




## Existing Street Section- 50' R.O.W.



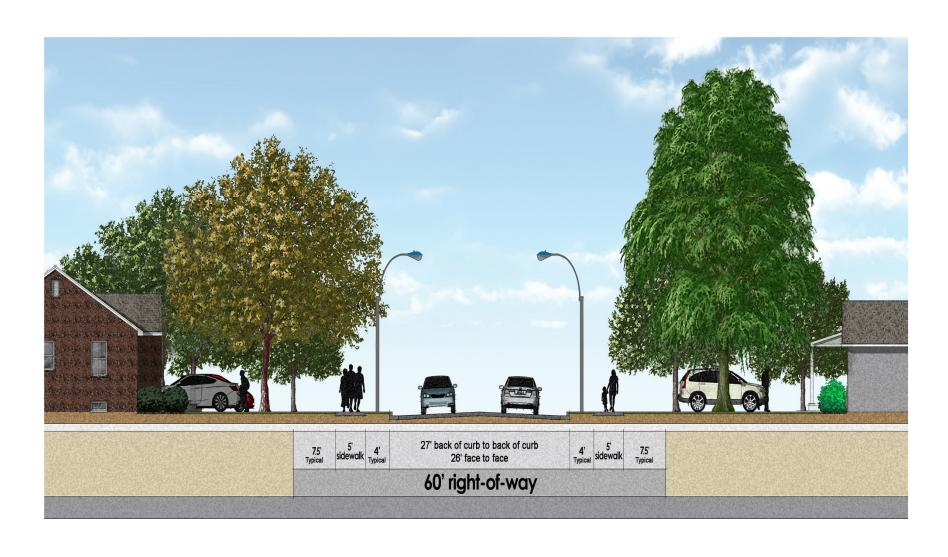
## Proposed Street Section- 50' R.O.W.




## **Existing Street Section- 60' R.O.W.**




## Proposed Street Section- 60' R.O.W.




## **Existing Street w/o Sidewalks**



# Proposed Street with Sidewalks



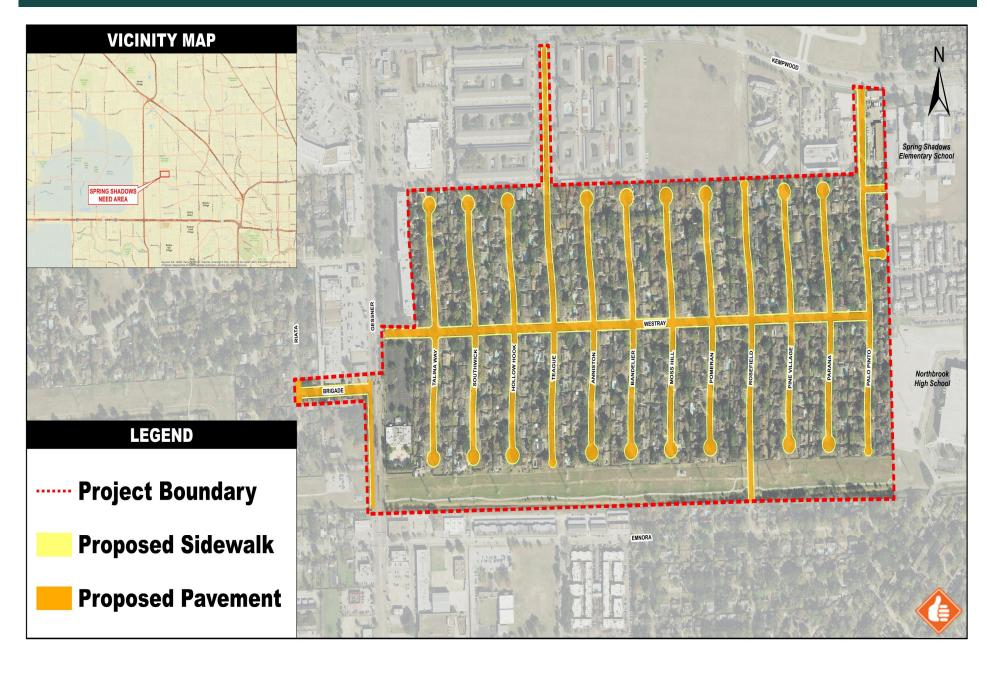
### **Existing Dead End Street w/o Cul-de-sac**



#### **Dead End Street with Modified Cul-de-sac**



# **Project Summary**





#### We want to hear from you



- Limit comments to project specific items
- Comments for non-project related items can be submitted through 311

Write your comments on Comment Card, or Email us your comments at: <a href="mailto:pwecip@houstontx.gov">pwecip@houstontx.gov</a>

- Reference "WBS No. M-410005-0001-3"
- Submit comments by <u>December 11, 2015</u>



