

University Boulevard Reconstruction Design Input Community Meeting

Carol Haddock, Deputy Director



AGENDA

- 1 WHAT WE KNOW
- 2 PROPOSED PLAN



University Boulevard ReconstructionIdentified Improvement Needs



Storm drainage



Pedestrian safety and accessibility



Pavement conditions and mobility



Existing bike lanes



Water and wastewater as needed

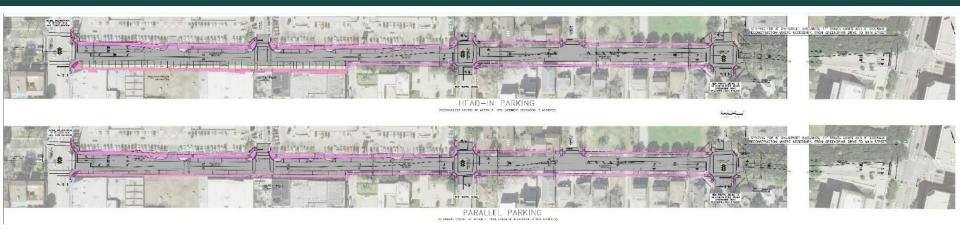


Parking Solutions





University Boulevard Reconstruction University Boulevard between Kirby Drive and Main Street



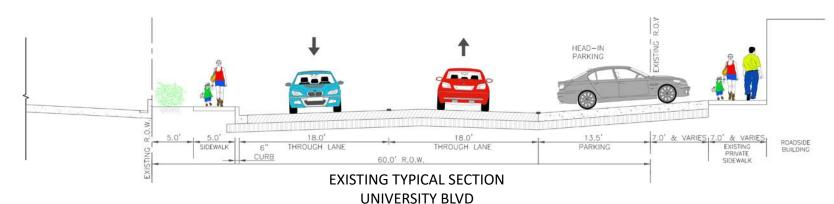
The City recommends head-in parking for businesses on the south side between Kirby Drive and Morningside Drive, if 100% easement dedication is achieved. If 100% easement dedication is not achieved, the alternative design uses parallel parking.



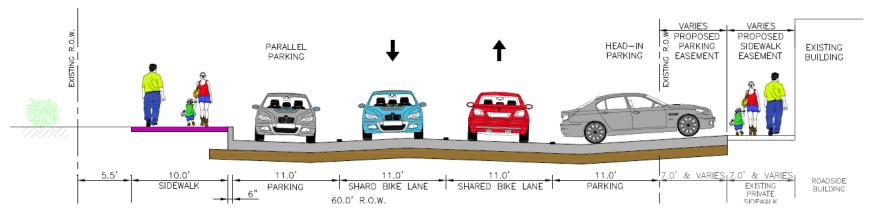




University Boulevard Reconstruction Cross Sections – Kirby Drive to East of Kelvin Drive



FROM KIRBY DRIVE TO EAST OF KELVIN DRIVE



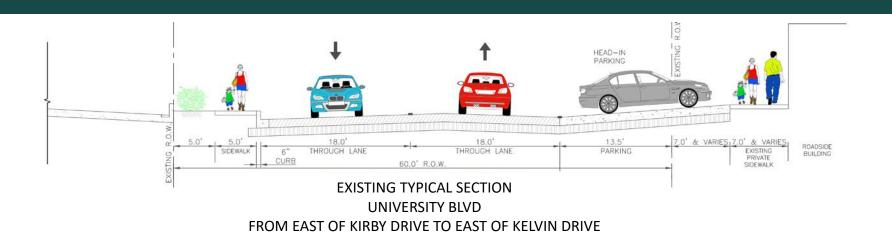
PROPOSED HEAD-IN PARKING TYPICAL SECTION

UNIVERSITY BLVD
FROM EAST OF KIRBY DRIVE TO EAST OF KELVIN DRIVE





University Boulevard Reconstruction Cross Sections – Kirby Drive to East of Kelvin Drive



PROPOSED SIDEWALK EASEMENT PARALLEL PARALLEL PARKING PARKING 10.0 11.0 17.0' & VARIES ROADSIDE PARKING SIDEWALK PARKING BUILDING PRIVATE SIDEWALK 60.0' R.O.W.

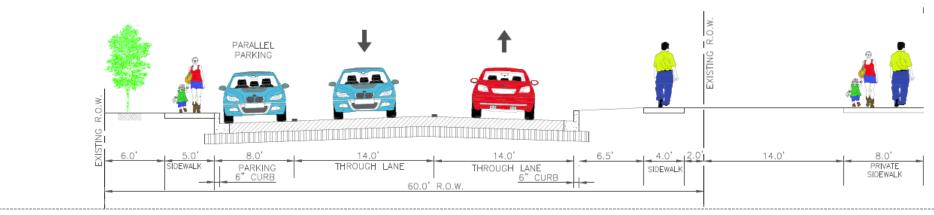
PROPOSED PARALLEL PARKING TYPICAL SECTION

UNIVERSITY BLVD
FROM EAST OF KIRBY DRIVE TO EAST OF KELVIN DRIVE

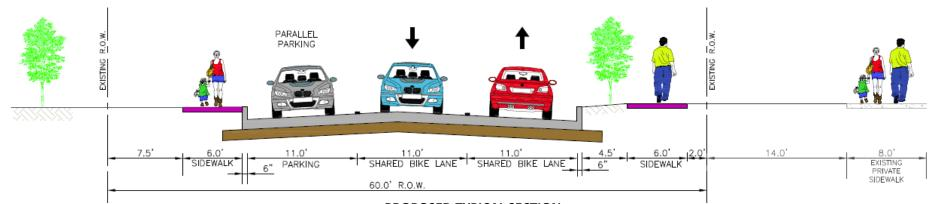




University Boulevard Reconstruction Cross Sections — East of Kelvin Drive to Morningside Drive



EXISTING TYPICAL SECTION UNIVERSITY BLVD FROM EAST OF KELVIN DRIVE TO MORNINGSIDE DRIVE



PROPOSED TYPICAL SECTION

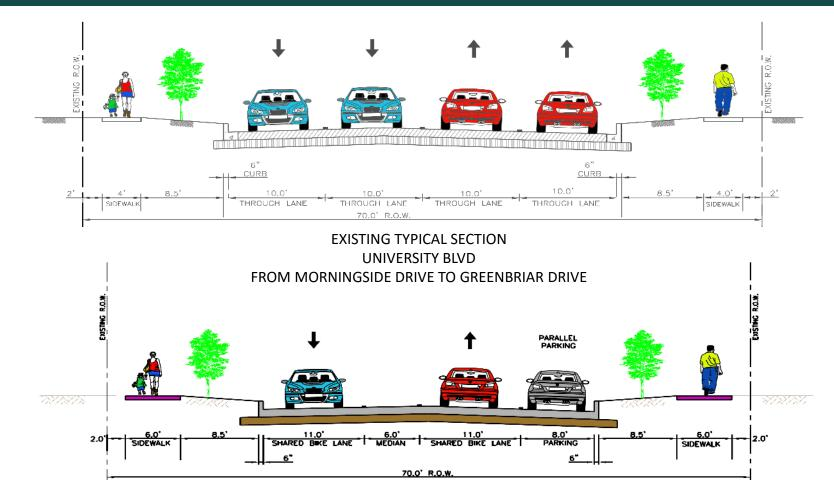
UNIVERSITY BLVD

FROM EAST OF KELVIN DRIVE TO MORNINGSIDE DRIVE





University Boulevard Reconstruction Cross Sections – Morningside Drive to Greenbriar Drive



PROPOSED TYPICAL SECTION

UNIVERSITY BLVD

FROM MORNINGSIDE DRIVE TO GREENBRIAR DRIVE





University Boulevard Reconstruction Morningside Drive Intersection

EXISTING MORNINGSIDE DRIVE INTERSECTION



PROPOSED MORNINGSIDE DRIVE INTERSECTION





LEGEND:



PROP/RECONSTRUCTED TRAFFIC SIGNAL

PROP PAVEMENT BACK OF CURB

PROP PAVEMENT EDGE
PROP CONC. PVMT.

PROP SIDEWALK

EXISTING R.O.W.

PROP R.O.W.



University Boulevard Reconstruction Greenbriar Drive Intersection

EXISTING GREENBRIAR DRIVE INTERSECTION



PROPOSED GREENBRIAR DRIVE INTERSECTION

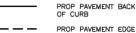




LEGEND:



PROP/RECONSTRUCTED TRAFFIC SIGNAL







PROP R.O.W.





University Boulevard Reconstruction Stockton Drive Intersection

EXISTING INTERSECTION LAYOUT




PROPOSED INTERSECTION LAYOUT





LEGEND:



EXISTING R.O.W.



University Boulevard ReconstructionProposed Timeline



We Want Your Input

Fill out a comment card tonight

Or email us your comments at: pweplanning@houstontx.gov www.RebuildHouston.org

YOUR INPUT BY

April 21, 2017

WILL HELP US STAY ON SCHEDULE

