

Westbury Public Input Meeting

Carol Haddock, Interim Deputy Director

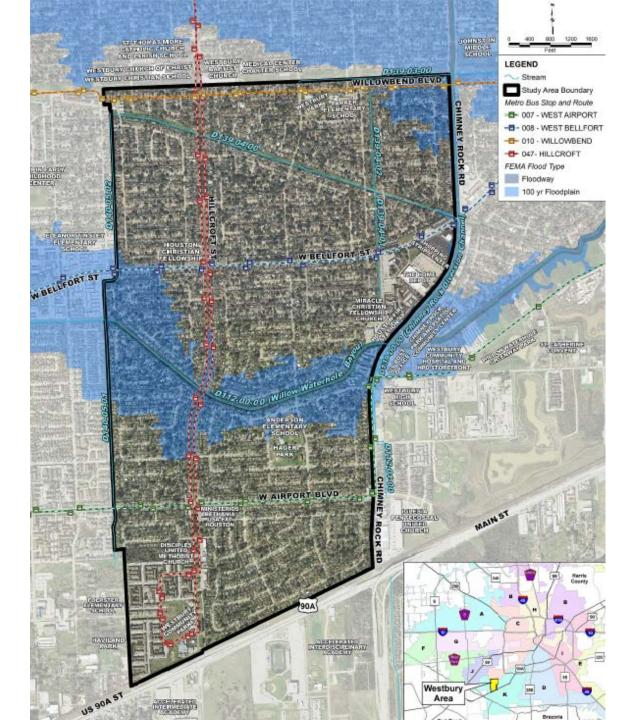


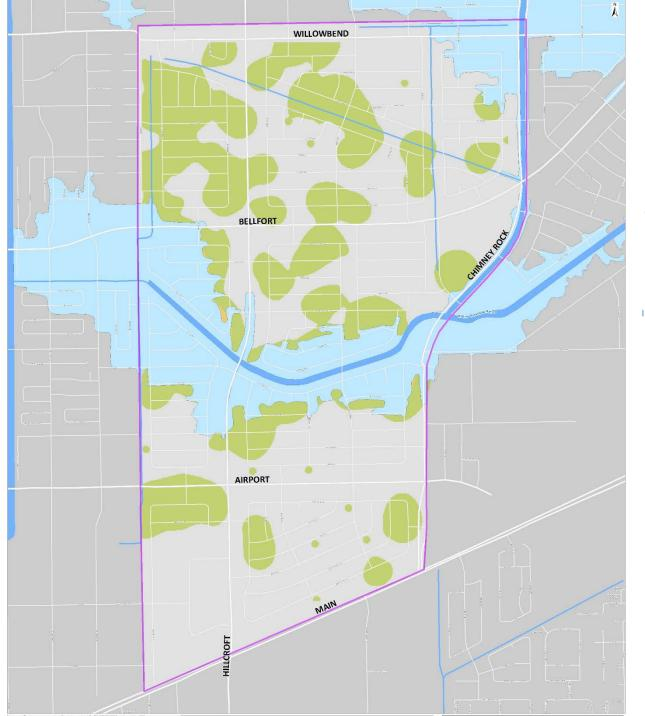


AGENDA

- 1 WHAT WE KNOW
- 2 PROPOSED PLAN





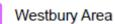


Density of Reported Structural Flooding

High

Medium







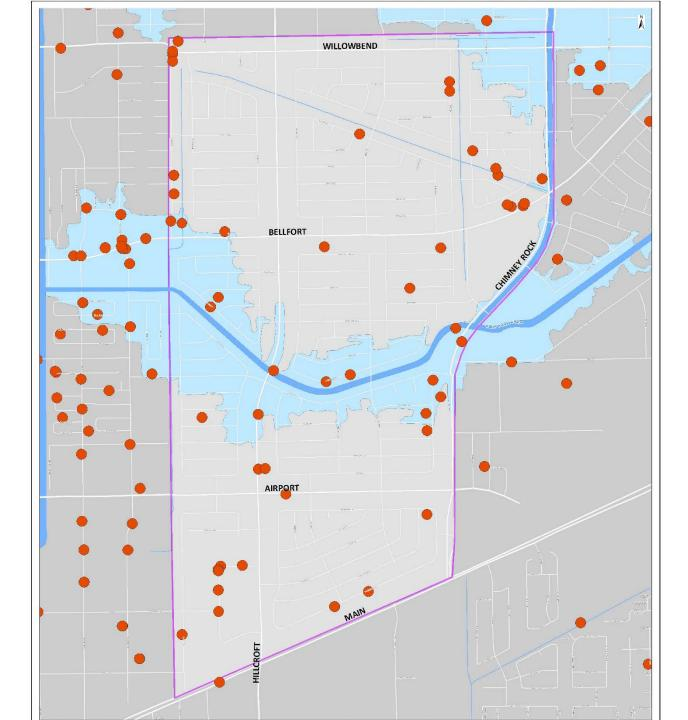


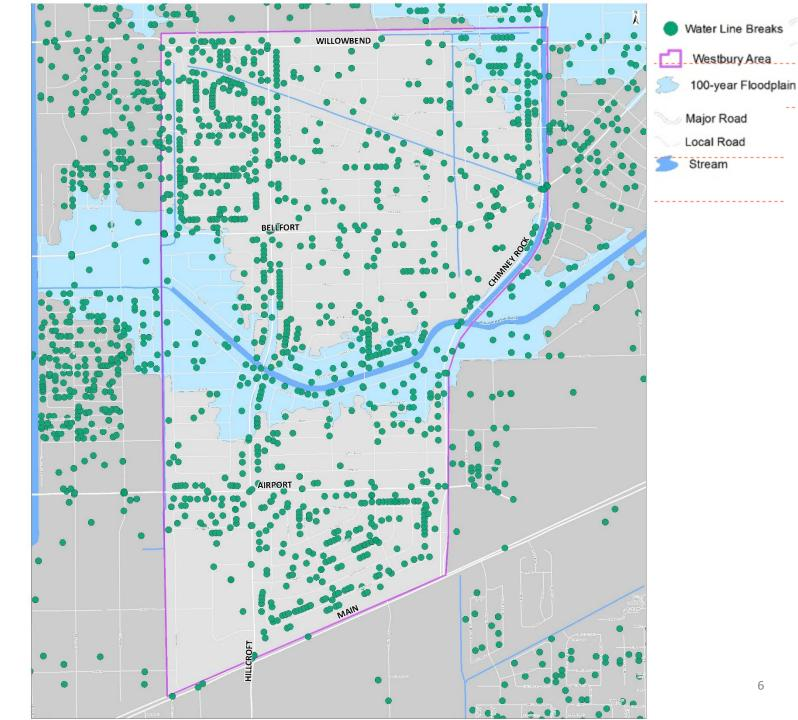


Floodway



100-year Floodplain





2017-2021 CAPITAL IMPROVEMENT PLAN (\$ Thousands)

CITY OF HOUSTON - STORM DRAINAGE SYSTEM

Project: Westbury Area Drainage and Paving	Projec	et No.	M-410028		
Project Description					
Project provides for the ROW acquisition, design and construction of storm drainage improvements, necessary concrete paving, curbs, sidewalks, driveways, and underground utilities. This project includes nine (9) sub-projects.	City Cour	ncil District			
	Location	K	Key Map	530Y,531W,531X,57 0D,570H,571A,571E, 571J	
	Served		Location Code		
	Category		Sub-Cat		
Project Justification		•		•	
The project addresses a need identified and prioritized through the ReBuild Houston Process utilizing a worst first methodology, objective data and benefit/cost analysis. The project will be designed and constructed to improve drainage of streets and reduce the risk of structural flooding.	Units				
	Start Year				

Project Allocation	Previous Appropriations	Fiscal Year Planned Appropriations					2017 - 2021	Project
		2017	2018	2019	2020	2021	2011 - 2021	Total
Design		1,388					1,388	1,388
Construction					5,267		5,267	5,267
Total Allocation		1,388			5,267		6,654	6,654
Source of Funds:								
4042 - Storm Drainage DDSRF		1,388			3,990		5,378	5,378
8500 - Water & Sewer Cons. Const. Fund					1,276		1,276	1,276
Total Funds		1,388			5,267		6,654	6,654

2013 Planning (Ongoing) **2016**Design (Ongoing)

2020 Scheduled Construction **2022** Scheduled Completion



BREAKOUT GROUP DISCUSSION

Who, what, where, when, why and how?

EXAMPLE QUESTIONS TO DISCUSS

What is being used (Points of Interest)

- Schools, Community Centers, Churches, etc.
- Bus stops
- Sidewalks

Who uses it?

- School buses
- Metro Buses
- Pedestrians School children, elderly, dog walkers, joggers
- Cars

How is it used?

- On-street parking
- Temporary waiting/pick up area
- Jogging/dog walking route
- Cars cutting through on your street to avoid the main road?

When – what time of day?

After school, weekends, early mornings, etc.







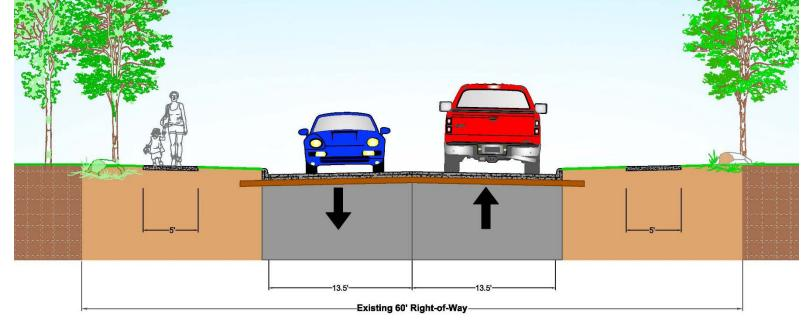
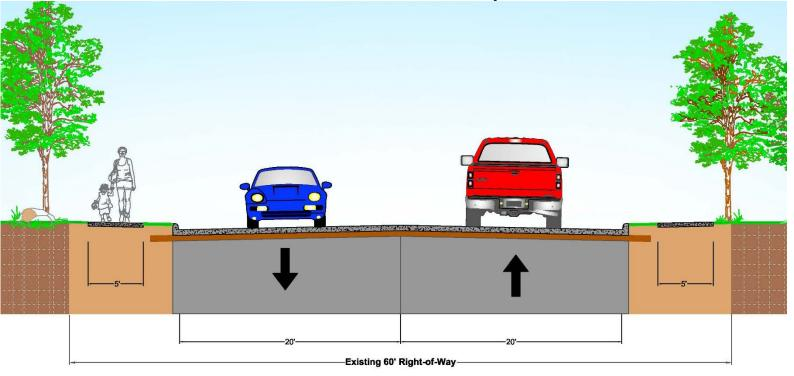


Exhibit - For Discussion Purposes

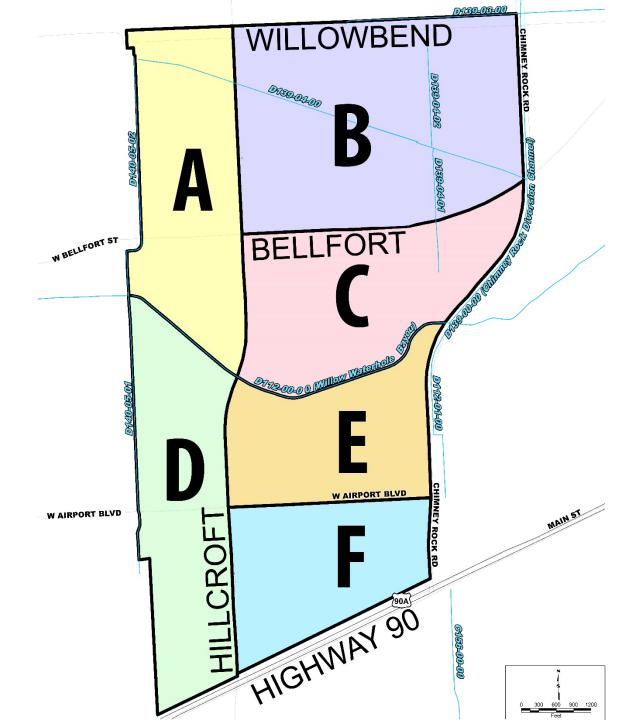




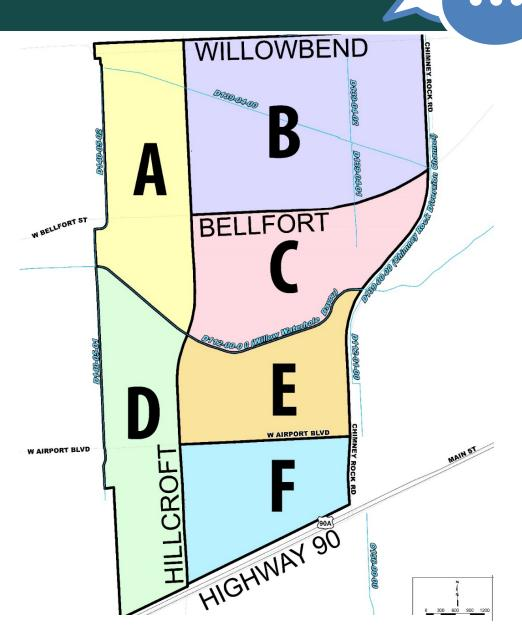
PLEASE FIND YOUR BREAKOUT GROUP







What We Heard



We Want Your Input

Fill out a comment card tonight

Or email us your comments at: pweplanning@houstontx.gov www.RebuildHouston.org

YOUR INPUT BY

MAY 31, 2016

WILL HELP US STAY ON SCHEDULE







